







# Impact of the 2022 Hunga Volcano on Global Middle Atmosphere Water Vapour and Introduction of the Swiss H<sub>2</sub>O Hub

Alistair Bell<sup>1,2</sup>, Gunter Stober<sup>1,2</sup>, Simone Brunamonti<sup>4</sup>, Yann Poltera<sup>5</sup>, Frank Wienhold<sup>5</sup>, Gonzague Romanens<sup>3</sup>, Giovanni Martucci<sup>3</sup>, Adrianos Filinis<sup>1,2</sup>, Renaud Matthey<sup>1,2,3</sup>, Alexander Haefele<sup>3</sup>, Thomas Peter<sup>5</sup>, Lukas Emmenegger<sup>4</sup>, Béla Tuzson<sup>4</sup> and Axel Murk<sup>1,2</sup>

1. Institute of Applied Physics, University of Bern, Bern, Switzerland 2. Oeschger Centre for Climate Change Research, University of Bern, Bern, Switzerland 3. MeteoSwiss - Federal Office of Climatology and Meteorology, Payerne, Switzerland

4. Empa, Laboratory for Air Pollution/Environmental Technology, Dübendorf, Switzerland 5. ETH Zürich, Institute for Atmospheric and Climate Science, Zürich, Switzerland

### Hunga Tonga Water Vapour

• The Hunga Tonga Hunga Ha'apai volcanic eruption released an estimated 150 Tg of water vapour into the atmosphere, with the plume height reaching up to 55km<sup>1,2</sup>.

## Radiative Impact at 14km asl

- Using same methodology, but with data retrieved from MIAWARA over Bern, CH
- Positive anomaly, increases through summer 2023
- Difference less pronounced than at latitude of eruption magnitude

• Over the following two years, water vapour was transported across the globe.

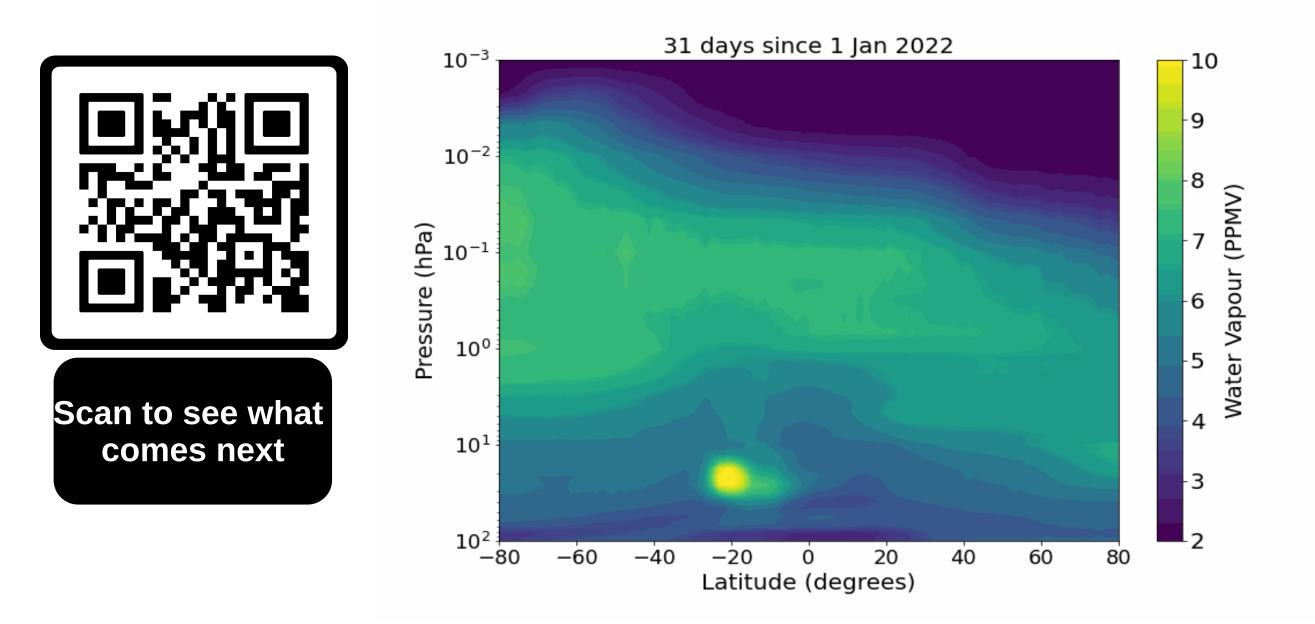


Figure 1: Zonal mean water vapour mixing ratio from the Microwave Limb Sounder onboard the Aura satellite, from 1<sup>st</sup> January 2022 until the 20<sup>th</sup> September 2023.

## **Observations above Bern, CH [49° North]**

- Instrumental dataset: MIddle Atmosphere WAter vapour RAdiometer (MIAWARA); Aura MLS; ACE-FTS
- Good agreement between all instruments
- Higher than average H2O in summer 2022, very large anomaly in

and height of water vapour anomaly important

• Mean increase in long-wave downwelling: 0.06W/m<sup>2</sup>

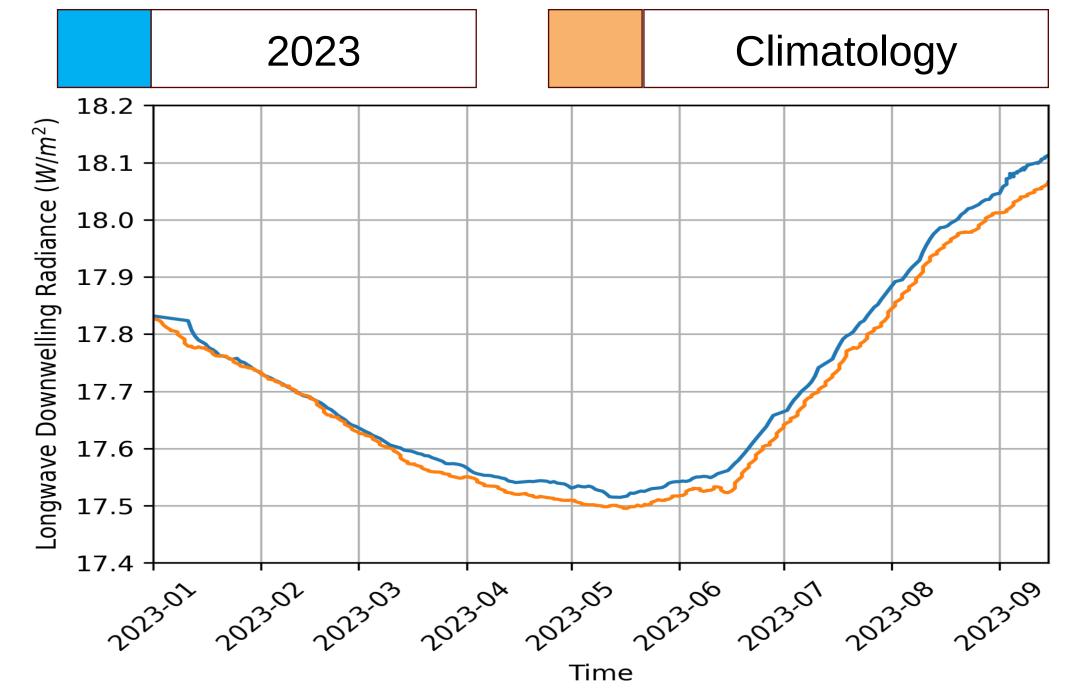


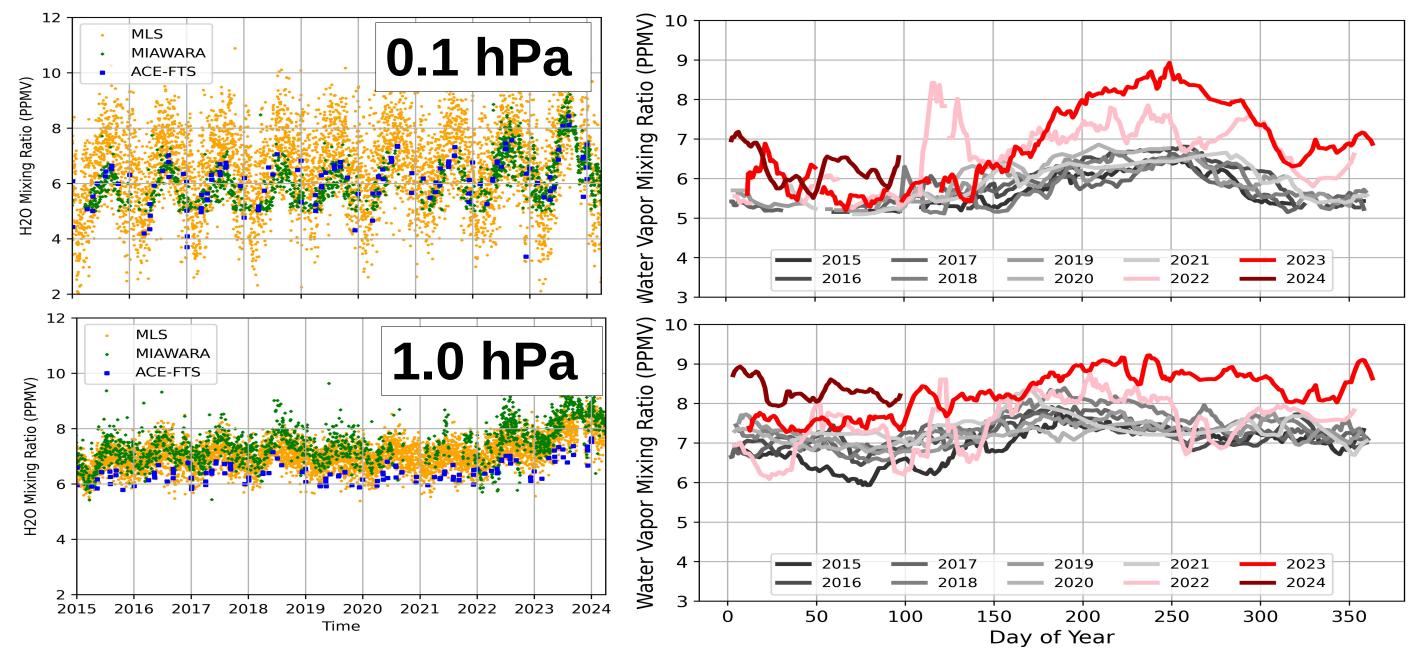
Figure 4: Simulated long-wave downwelling radiation at 14km asl above Bern one year after the eruption of the Hunga volcano.

#### Swiss H<sub>2</sub>O Hub

**Objective**: Close critical observational gaps in the atmospheric water vapour profile from the surface to the mesosphere by combining in-situ and remote sensing observations in a development/testing phase and a monitoring phase.

#### summer 2023

### • As of March 2024, above average mixing ratios persist



**Figure 2**: Water vapour mixing ratio above Bern, CH observed by three instruments between 2015 and 2024 (left); mixing ratio from MIAWARA showing the year-by-year differences.

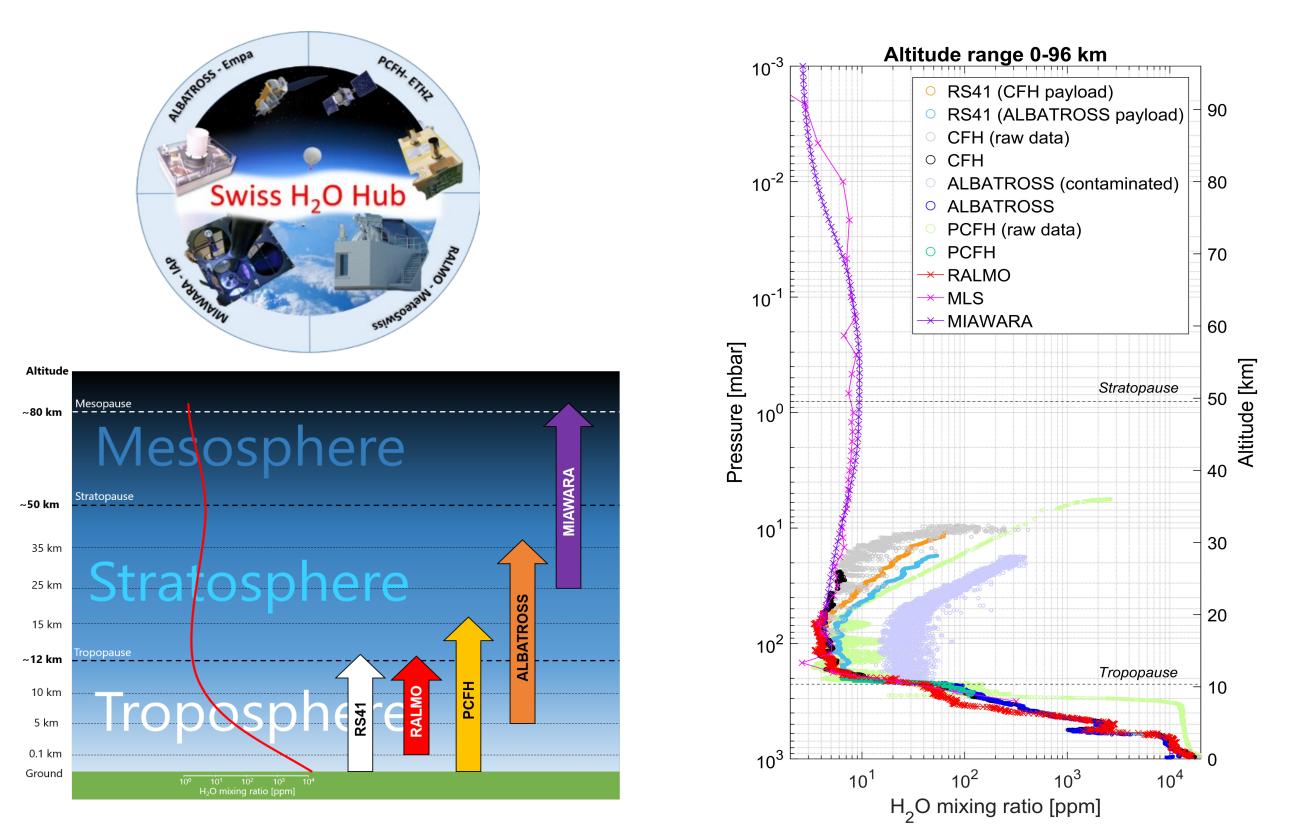
## Simulating Long-wave Downwelling Radiation

- Line by line radiative transfer simulations performed with the Atmospheric Radiative Transfer (ARTS)
- CO<sub>2</sub>, H<sub>2</sub>O and O<sub>3</sub> most radiatively important gases for long-wave downwelling at bottom of stratosphere (14km asl).

Continuously re-visiting calibration, traceability, and homogeneity of this Essential Climate Variable (ECV) to guarantee usability for climate monitoring

#### Instruments:

- ALBATROSS (balloon-borne laser spectrometer)
- PCFH (Peltier-cooled frostpoint hygrometer)
- MIAWARA (middle atmosphere microwave radiometer)
- RALMO (Raman lidar for meteorological observations)
- Auxiliary measurements (RS41, CFH, MLS)



• "Simulated annealing" method<sup>3</sup> was used to select a reduced number of frequencies Total long-wave downwelling radiation simulated from 5 elevation angles

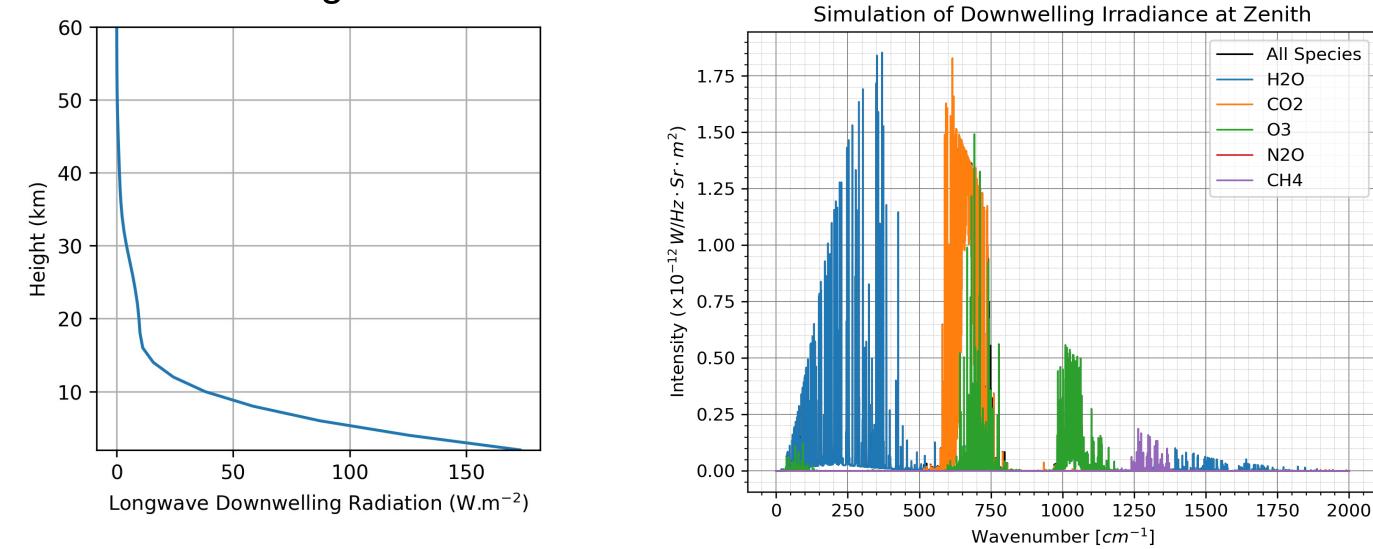


Figure 3: Simulated downwelling radiative power at different heights above the surface for a typical atmospheric profile above Bern, CH (left); spectral radiant intensity at a zenith viewing angle originating with the main emitting gases highlighted.

**Figure 5**: Swiss H2O Hub instruments and their operating range (left); results from the first field campaign showing measurements from all instruments on the 17<sup>th</sup> August 2023.

#### References

1. Millan, Luis, et al. "The Hunga Tonga-Hunga Ha'apai hydration of the stratosphere." Geophysical Research Letters 49.13 (2022): e2022GL099381.

2.Carr, James L., et al. "Stereo plume height and motion retrievals for the record-setting Hunga Tonga-Hunga Ha'apai eruption of 15 January 2022." Geophysical Research Letters 49.9 (2022): e2022GL098131.

3. Buehler, Stefan A., et al. "Efficient radiative transfer simulations for a broadband infrared radiometer—Combining a weighted mean of representative frequencies approach with frequency selection by simulated annealing." Journal of Quantitative Spectroscopy and Radiative Transfer 111.4 (2010): 602-615.